







• Visegrad Fund









CLIMATE CHANGE & SUSTAINABLE DEVELOPMENT: NEW CHALLENGES OF THE CENTURY

MONOGRAPH

supported by

Visegrad Fund

Mykolaiv – Rzeszow 2021



Petro Mohyla Black Sea National University, Ukraine Rzeszow University of Technology, Poland



CLIMATE CHANGE & SUSTAINABLE DEVELOPMENT: NEW CHALLENGES OF THE CENTURY

MONOGRAPH

edited by Olena Mitryasova Piotr Koszelnik



Mykolaiv – Rzeszow 2021

UDC 502.131.1+551.58] = 111

Reviewers:

Oleg Aleksandrowicz, DSc, Professor, Head of the Department of Zoology and Animal Physiology, Institute of Biology and Earth Sciences, Pomeranian University in Slupsk, Poland;

Chad Staddon, Professor, PhD, FRGS, Associate Head of Department Geography & Environmental Management, University of the West of England, Director, International Water Security Network, United Kingdom;

Volodymyr Beglytsya, DSc, Professor, Vice-rector for scientific work of the Petro Mohyla Black Sea National University, Ukraine.

Approved for publication by the Academic Council of Petro Mohyla Black Sea National University, Ukraine (№7, 30.08.2021)

Climate Change & Sustainable Development: New Challenges of the Century: Monograph. – Mykolaiv: PMBSNU – Rzeszow: RzUT, 2021. – 492 p. Editors: prof. Olena Mitryasova & prof. Piotr Koszelnik

ISBN 978-617-7421-80-0

The monograph is devoted to problems strategy of sustainable development as a road map of civilization; sustainable development of territories; sustainable use and protection of flora and fauna; environmental biochemistry, physiology and medicine; food technology in the context of sustainable development; monitoring of the atmosphere, hydrosphere and climate management; circular economy; rational use of water resources and wastewater treatment; rational use of land resources and reclamation of disturbed lands; environmental education for sustainable development.

The book is written for scientists, lecturers, postgraduate students, engineers and students who specialize in the field of environmental researches.

The monograph prepared and funded under Visegrad Project. This project was made possible though Grant #22110149 from International Visegrad Fund.

Publishers: Petro Mohyla Black Sea National University, Ukraine 10, 68-Desantnykiv St., Mykolaiv, 54003, Ukraine tel.: +380512765568 e-mail: rector@chdu.edu.ua; http://www.chdu.edu.ua Rzeszow University of Technology, Poland Al. Powstańców Warszawy 12, 35-959, Rzeszow, Poland tel.: +48178651210; e-mail: kancelaria@prz.edu.pl; http://prz.edu.pl

Printed by: FOP Shvets V.M. Certificate subject publishing MK № 5078 from 01.04.2016

The authors of the sections are responsible for the reliability of the results. The project is co-financed by the Governments of Czechia, Hungary, Poland and Slovakia though Visegrad Grant from Inretnational Visegrad Fund. The mission of the fund is to advance ideas for sustainable regional cooperation in Central Europe.

> © Petro Mohyla Black Sea National University, Ukraine, 2021 © Rzeszow University of Technology, Poland, 2021

All rights reserved. No part of this publication may be reproduced, stored in retrieval system or animated or transmitted in any form or by any means, electronic, mechanical, photocopying, recording or otherwise without the prior permission of the publisher. Dedicated to the 25th anniversary of the Petro Mohyla Black Sea National University

CONTENTS

Foreword	7						
Structural Model of The Sustainable Development Strategy Implementation	,						
of Ukraine	9						
Olena Barabash, Nataliya Kukhtyk, Andrii Kukhtyk, Stanislav Shvedov	,						
Alteration of Natural Ecosystems by Plants Invasion: Insights from Soil							
Chemical Properties and Microbial Indices	19						
Lenka Bobuľská	17						
The Role of Automation in Ensuring the Involvement of Local Communities							
in Sustainable Development							
Anna Bozhenko, Vladimir Kubov, Hanna Burdelna	56						
Geoinformation System of Land Resources Management as a Tool for Land							
Reform Implementation in Territorial Communities on the Sustainable							
Development Dasis	67						
Mikhail Donchenko, Vladimir Yanchuk, Vasyl Koval', Dmytro Sterliev							
Actual State and Prospects of Using the Territory of the Rozdil Mining and							
Chemical Enterprise "Sirka" for the Construction of Renewable Energy Facilities	=(
Vasyl Dyakiv, Volodymyr Pohrebennyk, Olena Mitryasova, Alla Shybanova,	76						
Mykhailo Yaremovych							
Study of Sustainable Development of the Territories of Mining Influence							
and Chemical Enterprises Based on Environmental Pollutant Control	93						
Elvira Dzhumelia, Volodymyr Pohrebennyk							
Environmental and Regional Differences in Manifestation of Endometriosis							
in Women in the Košice and Prešov Region							
Jana Gaľová, Mária Konečná, Vincent Sedlák, Michaela Zigová,	103						
Janka Poráčová, Daniela Gruľová							
Quality of Surface Water and Fish Resources in Climate Change Context							
(the Ustya River Basin Example)	112						
Yulia Grokhovska, Ilona Parfeniuk							
Bottom Sediments of Reservoirs as a Source of Greenhouse Gases	100						
Renata Gruca-Rokosz, Maksymilian Cieśla, Piotr Koszelnik	123						
Environmental Safety of Wastewater Disposal - Factor of Sustainable							
Development of Cities	134						
Valentyna Iurchenko, Elena Lebedeva, Oksana Melnikova	-						
Field practice as a tool for Sustainable Environmental Education a Case							
Study In Alsó-Hegy	147						
Zoltán Juvancz, Rita Bodáné-Kendrovics, Krisztina Demény, Krisztián Koleszár							
The Relative Risk of Thyroid Cancer Incidence: Overview and Statistics in							
Ukraine							
Olha Kasiyan, Halyna Tkachenko, Natalia Kurhaluk, Jan Łukaszewicz,	159						
Svitlana Yurchenko, Alek Manenko							
Regional Characteristics of the Thyroid Pathology Among the Children							
Population in the Endemic Regions of Western Ukraine							
Olha Kasiyan, Halyna Tkachenko, Natalia Kurhaluk, Svitlana Yurchenko,	173						
Alek Manenko							

A New Method for the Determination of Phosphate Ions in Natural and	
Treated Wastewaters	193
Svitlana Kel'ina	
Contaminated Bottom Sediments - Methods of Reducing the Environmental	
Impact	204
Małgorzata Kida, Sabina Ziembowicz, Piotr Koszelnik	
Trends in the Formation of Snow Cover Against the Background of Global	
Climate Changes (According to Observations at the Ukrainian Antarctic	218
Station "Academic Vernadsky")	210
Serhii Klok, Anatolii Kornus, Olesia Kornus, Olena Danylchenko	
Marketing and Ecological Aspects of Management of Hydrocarbon Fuels	
Replacement with Fuel of Biological Origin at the Mining Enterprises	229
Oleksii Kofanov, Olena Kofanova, Oleksandr Zozul`ov	
Tabacco and Effect of Male Fertility	
Mária Konečná, Martin Hrivňák, Vincent Sedlák, Daniela Gruľová,	245
Jana Gaľová, Janka Poráčová	
Rational Land Use in the Land Management System	255
Olena Lazarieva, Andriy Mas	233
Eco-Friendly Synthesis of Gold Nanoparticles for Biomedical Applications	269
Ruslan Mariychuk	209
Environmental Risk and State of Surface Water Resources	270
Olena Mitryasova, Volodymyr Pohrebennyk, Yevhen Bezsonov, Andrii Mats	279
Weather's Comfort of Mykolaiv and Adaptation to Climate Change	200
Alina Nikulina	289
Searching for Sustainable Development	207
Pavel Nováček	297
Antibacterial Functionality of Leaf Extract of Ficus Benjamina L.	
(Moraceae) and its Cultivars Against Aeromonas Strains as an Alternative	
Approach for Sustainable Aquaculture	305
Agnieszka Pękala-Safińska, Halyna Tkachenko, Lyudmyla Buyun,	
Natalia Kurhaluk, Vitaliy Honcharenko, Andriy Prokopiv	
Assessment of the Environmental Condition of the Dnister River Basin	
Under Climate Change	321
Volodymyr Pohrebennyk, Olena Mitryasova, Alla Shybanova, Maria Ruda	
Ecological and Economic Aspects of Wastewater Treatment of Galvanic	
Production	337
Volodymyr Pohrebennyk, Anatolii Nester, Anastasiia Prydoloba	
Study of Changes in the Ecological Condition of the Psel River	2.40
Roman Ponomarenko, Svitlana Kovalenko	349
Technological Aspects of Anaerobic Whey Fermentation	250
Olga Sagdeeva, Galina Krusir, Alfred Tsykalo, Sergiy Bondar	359
The Optimal Solution for Sustainable Environmental Development	
Oksana Semernia	371
Recultivation of Disturbed Lands During the Liquidation of Sludge Storage	
Limited Liability Company "Ocean Shipbuilding Plant"	382
Victor Smyrnov, Svitlana Smyrnova, Ruslana Babushkina	
Adaptation of the Territorial Communities to the Global Climate Changes	201
Svitlana Sovhira, Oleksii Sytnyk, Nataliia Dushechkina	396
5	

Antibacterial Properties of Root and Stalk Extracts Of Chelidonium MajusL. (Papaveraceae) Against Enterococcus Faecalis StrainNataniel Stefanowski, Halyna Tkachenko, Natalia Kurhaluk	414
Transformation of the Water and Mass Exchange on the Shatsk National Natural Park Territory under the Influence of Climatic and Antropogenic Factors <i>Serhii Telyma</i>	431
Protective Forest Plantations as a System of Protection Biocenoses and Technocenoses from the Negative External Factors Impacts <i>Tetiana Tkachenko, Svitlana Abu Deeb</i>	442
Effects of Therapeutic Formalin-Induced Treatment on Oxidative Stress Biomarkers in the Gills of Rainbow Trout (Oncorhynchus Mykiss Walbaum) Halyna Tkachenko, Natalia Kurhaluk, Joanna Grudniewska	452
The State of the Fauna of Bats in the Ukrainian Azov Region in Modern Environmental Conditions <i>Anatoly Volokh, Petro Gorlov, Valery Siokhin, Igor Polishchuk</i>	468
The Impact of Climate Change on Workers in the Construction and Road Industries Working Outdoors <i>Olena Voloshkina, Olena Zhukova, Anastasia Kovaleva</i>	479

FOREWORD

Quality of life and sustainable development of society depends on the ability to join forces. Today the sustainable development concept is one of the main documents of development of the world and European countries, in particular the Visegrad countries. Among the great priorities of the movement of Ukraine to Europe, there are directives and regulations concerning sustainable development goals, namely the issue of climate change. Environmental management and climate change issues, environmental security and quality of natural resources, monitoring remain important, and the issue of adapting the national strategy for the future country's development to European policies is extremely relevant.

The problem is that in order to stop the worsening weather conditions by 2050, the increase in global temperature must be limited to about 1.5°C, in line with preindustrial levels. However, the world has already warmed to 1.2°C, thanks to the greenhouse gases that are released into the atmosphere, and the prospects for limiting further temperature increases over the next 30 years look distant. In fact, estimates based on current country pledges to cut emissions suggest that temperatures are likely to rise more than 2°C above pre-industrial levels by mid-century. In such a future, most of the planet is likely to suffer from drought; rainforests are at risk of extinction, and melting ice sheets will cause dangerous sea levels to rise and cause major changes in the behavior of ocean currents such as the Gulf Stream.

Environmental policy is a priority area of cooperation between Ukraine and the Visegrad. The innovative element is that Visegrad-Ukraine partners join efforts of academic and civil societies in the environmental field. Integration in the field may be achieved through the creation of a harmonized legal, regulatory, methodological, and organizational base that should meet the requirements of European and national environmental security. Actual new challenges are in implementing new Visegrad-Ukraine different methodologies into national practices aimed at goals of improving sustainable development. It is extremely important to improve the understanding of the content of European environmental activities in Ukraine. Professionals are gathered to exchange practices and experiences in the field of climate change and sustainable development. The attractive and close collaboration of the partners provides discussion and reflection on Visegrad-Ukraine research partnership and study experience with regard to environmental management, eco-innovations. The content of the monograph has a strong impact on all students, young researchers, and also officials, and publicity through getting knowledge about actual environmental policy in the field of climate change and sustainable development in the EU.

The main thematic topics of the monograph:

- ✓ Strategy of sustainable development as a road map of civilization;
- ✓ Sustainable development of territories;
- ✓ Sustainable use and protection of flora & fauna;
- ✓ Environmental biochemistry, physiology and medicine;
- ✓ Food technology in the context of sustainable development;
- ✓ Monitoring of the atmosphere, hydrosphere and climate management;
- ✓ Circular economy;
- ✓ Rational use of water resources and wastewater treatment;
- ✓ Rational use of land resources and reclamation of disturbed lands;
- ✓ Environmental education for sustainable development.

The book is co-financed by the Governments of Czechia, Hungary, Poland and Slovakia though Visegrad Grant from Inretnational Visegrad Fund. The mission of the fund is to advance ideas for sustainable regional cooperation in Central Europe.

There are chapters of scientists from Visegrad countries and Ukraine on the book's pages. There is especially the wide geography of Ukrainian scientists on the pages of the monograph.

The monograph is the result of the scientific achievements of scientists, leading specialists from universities and organizations:

We express our sincere thanks to all the authors, esteemed colleagues, who in a short time presented the own, original, interesting researches on the problems of climate change and sustainable development, contributing to this book was published.

In the future we hope that the scientific works are on the pages of this edition will find creative affiliate cooperation through successful joint implementation of actual ideas, proposals, scientific and practical developments.

We would like to thank the International Visegrad Fund for supporting the publication of the book within the Grant #22110149.

Prof. Olena Mitryasova & Prof. Piotr Koszelnik Mykolaiv & Rzeszow September 2021

STUDY OF CHANGES IN THE ECOLOGICAL CONDITION OF THE PSEL RIVER

Dr. Roman Ponomarenko,

Svitlana Kovalenko

National university of civil defence of Ukraine, Ukraine, e-mail: prv1984@nuczu.edu.ua, kovalenkos@nuczu.edu.ua

ABSTRACT

The article analyzes the changes in the ecological status of the water of the Psel river and identifies possible causes of its pollution. The change in the ecological status of the surface water body was carried out by analyzing the data of monitoring and ecological assessment of water resources of Ukraine of the State Agency of Water Resources of Ukraine for the period 2010-2020. The change in the content of the main normative indicators that determine the ecological status of the surface water body is analyzed: polyphosphates, chlorides, nitrates and nitrites, ammonium and sulfates. The analysis was carried out according to the control of water intake from 6 posts along the entire length of the watercourse of the river Psel in Ukraine. As a result of the analysis, it was found that further change in the ecological status of the surface water body in the direction of its improvement requires the development and implementation of a reliable and effective model for forecasting its ecological status. In the future, the results of the study can be used in the development and implementation of a reliable and effective model for forecasting its ecological status.

Keywords: surface water bodies, pollutants, water intake posts, concentration of normative indicators, Psel river

INTRODUCTION

Ukraine is one of the countries with insufficient water resources. Water natural resources of Ukraine are, first of all, local and transit runoff of rivers, water reserves of lakes, artificial reservoirs and underground horizons.

Due to the constant development of industry, pollutants are released into the atmosphere, into surface water bodies and the disposal of hazardous waste. Thus, the objects of the natural environment are continuously polluted. Mankind makes a lot of efforts to regulate emissions into the environment: install treatment plants, dispose of waste, introduce new processes in the enterprise, which are environmentally friendly, etc. [1, 4]

Water resources are an important component of human life. Every year, the man-made load is constantly growing and issues related to water quality are becoming increasingly important. Continuous human activity constantly leads to deterioration of water quality and ecological regime of river runoff. Man-made activities can lead to regional and global environmental changes. Changes in the quality of water with a tendency to constant deterioration are observed in almost all surface sources of water supply in the country. Today, quite acute and vital

environmental problems associated with the hydrosphere of the planet are the conditions for providing the population with quality drinking water and the ability to improve its quality, including by improving the ecological status of surface water bodies.

The problem of assessing water quality at the present stage of development of society is important and of paramount importance and occupies a central place in water protection activities [2]. The ecological problem of hydrosphere protection at the economic and technogenic level has a significant impact on the ecological state of surface water bodies, which requires monitoring studies using modern interactive online cartographic resources.

To obtain a holistic picture of the current environmental situation, large enough administrativeterritorial units of the industrialized countries of the world, in particular Ukraine, even with the gradual reduction of industrial potential, use environmental monitoring. The main component of such monitoring is the process of obtaining the necessary initial data (for example, the results of analysis of surface water samples).

In Ukraine, the main thing is the monitoring of surface water bodies within the river basin. Following the approval in 2018 by the Cabinet of Ministers of Ukraine of the Procedure for State Water Monitoring, surface water monitoring is carried out to ensure the collection, processing, storage, synthesis and analysis of information on the status of surface water bodies, forecasting its changes and developing scientifically sound recommendations for decision-making in the field of use, protection of water and reproduction of water resources.

Objects of state water monitoring are: massifs of surface waters (surface water bodies or their parts), including coastal waters and zones (territories), which are subject to protection; massifs of groundwater (groundwater bodies or parts thereof), including areas (territories) that are subject to protection; sea waters within the territorial sea and the exclusive maritime economic zone of Ukraine, including zones (territories) subject to protection.

State monitoring of waters is carried out by the Ministry of Environmental Protection and Natural Resources of Ukraine, the State Agency of Water Resources of Ukraine, the State Service of Geology and Subsoil of Ukraine, the State Emergency Service, and the State Agency of Ukraine for Exclusion Zone Management (in the exclusion zone and the zone of unconditional (compulsory) resettlement of the territory that was exposed to radioactive contamination as a result of the Chornobyl catastrophe).

According to the Procedure [1], state water monitoring is divided into several types: diagnostic monitoring, operational monitoring, research monitoring and seawater monitoring.

Diagnostic monitoring is performed to assess the impact of man-made loads on surface and groundwater bodies. For surface water bodies, diagnostic monitoring is carried out only in the first year of state monitoring, and for groundwater - the first two years.

Operational monitoring is carried out annually to assess changes in the ecological and chemical status of surface water bodies and in the quantitative status and chemical composition of groundwater. They also study the trends of increasing concentrations of pollutants in water bodies, which are caused, inter alia, by man-made impacts on the environment.

Research monitoring is carried out only for surface water bodies in order to establish the reasons that lead to the impossibility of achieving environmental standards for these objects. In order to conduct research monitoring, the subjects of state monitoring independently determine the sampling points for its conduct.

Seawater monitoring is carried out for the territorial sea and the exclusive maritime economic zone of Ukraine. The purpose of this monitoring is to study the ecological status of seawater and assess the impact of natural and anthropogenic factors on the status of seawater.

Subjects of monitoring conduct monitoring on certain indicators and enter the obtained data into the relevant documents with further analysis, summarizing and indicating recommendations, if necessary.

METHODS AND EXPERIMENTAL PROCEDURES

In Ukraine, almost 80% of the population is supplied with drinking water from surface water bodies. Within Ukraine, the Psel river flows through the territory of Sumy and Poltava regions. The river Psel is part of the Dnieper river basin (it is its left tributary). The length of the Psel river, which flows through the territory of Ukraine is 502 km, and in total – 717 km. The catchment area of the Psel river in Ukraine is 16.27 thousand km². The sources are located in the Russian Federation, within the Belgorod region. About 10 small reservoirs have been created on the Psel river. Most of them are located at HPPs (Nizivska, Malovorozhbyanska, Mykhailivska, Bobrivska, Shyshatska, Ostap'evska, Sukhorabivska). The right tributaries of the Psel river are Oleshnya, Sumka, Vorozhba, Mezhyrichka, Grun, Vuzka, Vovnyanka, Balakliyka, Khorol, and the left - Udava, Syrovatka, Vilshanka, Budylka, Borovenka, Vepryk, Bobryk, Lyutenka.

In the water of the main waterway of the country - the Dnieper river, environmentalists have identified more than 160 pollutants, namely: acids, alkalis, mineral salts, petroleum products and pesticides and others. It is known that pollutants have been found in the river, to which water treatment systems are not adapted.

The main problems of surface water bodies today are:

- large littering of shores;

- construction of coastal protection strips;

- deterioration of hydraulic structures, which threatens accidents and pollution of water bodies; excessive overgrowing of water area with aquatic vegetation;

- drainage of rain sewerage practically without cleaning;

- discharge of untreated municipal wastewater from apartments that are not connected to the centralized sewerage system;

- weakening of state control over environmental offenses;

- inefficient water monitoring system;

- imperfection of the existing system of public administration in the field of use, protection and restoration of water resources, lack of clear delineation of functions;

- non-full use of domestic scientific innovations in the field of biochemistry.

The main sources of man-made load on surface water bodies in Ukraine are:

- industrial wastewater;

- outdated systems, drainage and wastewater treatment;

- domestic wastewater, which is dominated by feces, surfactants, fats, microorganisms, including pathogenic;

- precipitation, which contains chemicals of air of industrial origin;

- precipitation and meltwater from agricultural lands with residues of mineral fertilizers and plant protection products, organic matter;

- sewage from city streets - they contain petroleum products, phenols, oxides of heavy metals;

- Lack in some regions of Ukraine of the basin principle of management, control and responsibility for the state of surface sources of drinking water supply [6].

In wastewater containing large amounts of organic matter, blue-green and brown algae, phytoplankton multiply rapidly, and biological oxygen consumption increases. As a result, anaerobic processes that determine eutrophication (increase of biological productivity during the accumulation of nutrients under the influence of anthropogenic or natural factors) begin to predominate in the reservoir.

Analysis of changes in the ecological status of surface water bodies is carried out on the basis of comparative analysis of their hydrophysical, hydrochemical, hydrobiological, bacteriological, toxicological and other indicators that reflect the characteristics of abiotic and biotic components of aquatic ecosystems.

Standardized indicators, which are most often used to determine the quality of surface water bodies, are divided into:

1) oxygen - includes dissolved oxygen in water, biochemical oxygen demand, chemical oxygen demand;

2) toxicological - combines ammonium nitrogen, nitrites and heavy metals;

3) sanitary-toxicological - determines the content of nitrates, heavy metals and mineralization with all its components;

4) fishery - combines petroleum products, phenols and pesticides.

Assessment of the quality of surface water bodies is necessary in cases where it is necessary to trace the trend of spatio-temporal changes in water status under the influence of natural and man-made processes.

The State Agency of Water Resources has launched an interactive map «Monitoring and environmental assessment of water resources of Ukraine» [3]. On the map it is possible to track the data of monitoring of surface water bodies for a certain period of time on indicators such as: nitrates, nitrites, phosphates, ammonium ions, sulfates.

Based on the monitoring data of the State Agency of Water Resources, an analysis of changes in the ecological status was carried out, according to the main indicators of the Psel river for 2010-2020.

The analysis was carried out on the basis of data from 6 water sampling posts in the Psel river (Figure 1): 1) Psel river, 528 km, Krasnopil district, administrative road of the city; 2) Psel river, 480 km, the village of Velyka Chernetchyna, the administrative road of the city above the technical water intake of Sumy; 3) Psel river, 444 km, Chervone village, below Sumy, administrative road of the city; 4) Psel river, 405 km, Bishkin village, administrative road of the city; 5) Psel river, 350 km, Kaminne village, administrative road of the city, border of Sumy and Poltava regions; 6) Psel river, 172 km, Velyka Bagachka urban-type settlement, technical water intake of the settlement [3, 5].

THE RESEARCH RESULTS AND DISCUSSIONS

To date, the assessment of qualitative changes in surface water bodies is performed by comparing the chemical composition of water at sampling points upstream and downstream. The reliability of the obtained results should be carried out taking into account the error of determination and averaging of concentrations of substances, due to the expediency of taking into account the condition of seasonal recurrence of the chemical composition of water in the annual cycle each year. In this regard, a comparative analysis was conducted on an average annual basis [7].

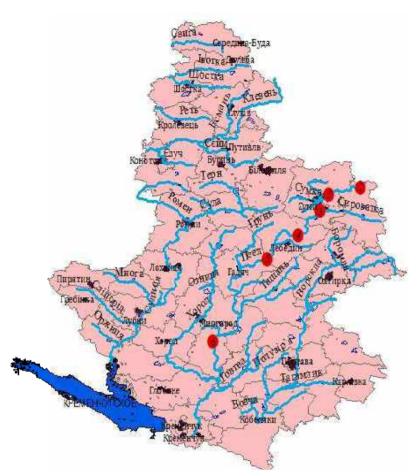


Fig. 1. Schematic placement of the existing 6 checkpoints of water intake, according to which the study was conducted (names are given in the original language)

Nitrogen and its compounds get into surface water bodies with domestic and industrial effluents from waste of livestock complexes and farms, mineral fertilizers. The increased content of ammonium indicates the deterioration of the sanitary condition of the water. The increase in concentration is due to the inflow into domestic waters of domestic wastewater, nitrogen and organic fertilizers. The content of ammonium in high concentrations in drinking water has a negative effect on the human body. Blood pressure may rise, there are various disorders of the liver and kidneys. The main source of nitrates and nitrites in the environment is nitrogen fertilizers. The source of nitrogen in natural waters is decomposed protein residues.

The content of chloride ions in surface water bodies is due to its widespread use in public utilities, such as water disinfection and the destruction of bacteria. Lack of chlorine in the human body leads to general weakness, decreased blood pressure, loss of appetite, etc. When chlorine is added to water, trihalomethane compounds can be formed. Getting into the human body cause asthma, skin diseases, diseases of the cardiovascular system, disorders of the gastrointestinal tract. Also, these compounds are carcinogenic, provoking the development of cancer.

Phosphorus is a necessary chemical element necessary for living organisms. When it hits surface water, it causes algae, especially blue-green ones, to grow rapidly, disrupting the natural biosystem. Phosphates have a negative effect on human health. If there is a large amount of water used for bathing and washing dishes, dermatitis and irritation may occur.

The content of nitrates and nitrites is an indicator of the chemical composition of natural water used in environmental assessment. This information is also needed when deciding on the balance of nutrients, the relationship between the life processes of aquatic organisms and the chemical composition of water. Nitrates enter water bodies during the decomposition of animal and plant proteins by microorganisms, when ammonium compounds are released, which are oxidized to nitrites and nitrates upon contact with air. The consequence of nitrate consumption is the formation of methemoglobin. The transport of oxygen to human tissues is disturbed, in the future there is a violation of the nervous system. Excess nitrate content also leads to disorders of the pancreas and thyroid glands, cancer, heart failure, kidney disease, cardiovascular disease.

The content of sulfates in natural waters varies widely and is due to the leaching of saltcontaining rocks or discharge into reservoirs of industrial and domestic wastewater. The main source of sulfates in surface waters are the processes of chemical weathering and dissolution of sulfur-containing minerals, mainly gypsum, as well as oxidation of sulfides and sulfur. Significant amounts of sulfates enter the reservoirs in the process of extinction of organisms, oxidation of terrestrial and aquatic substances of plant and animal origin and with underground runoff.

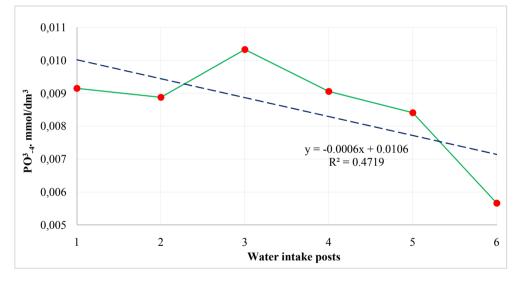


Fig. 2. Average annual concentrations of phosphate ions (polyphosphates) at the posts of water intakes of the river Psel for the period from 2010 to 2020

After analyzing Figure 2, we can conclude that in the river Psel there is a decrease in the total phosphate content from post 1 to post 6. Regression equation of the detected dependence: y = -0.0006x + 0.0106 reliability of approximation $R^2 = 0.471$.

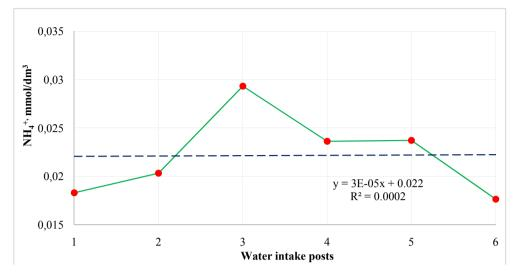


Fig. 3. Average annual concentrations of ammonium ions at water intake posts of the Psel river for the period from 2010 to 2020

At the same time there is a significant increase in post 3. Figure 3 shows that in the river Psel there is no change in the total ammonium content from post 1 to post 6. Regression equation of the detected dependence: y = 3E + 05x + 0.022 reliability of approximation $R^2 = 0.0002$. The ammonium content increases in post 3.

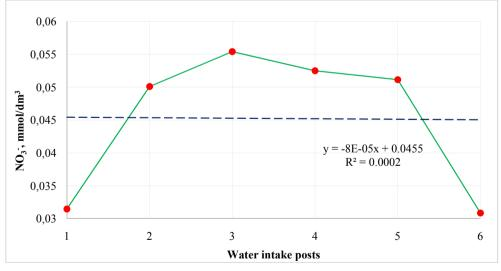


Fig. 4. Average annual concentrations of nitrate ions at the posts of water intakes of the river Psel for the period from 2010 to 2020

Considering Figure 4, we can say that in the river Psel decreases the content of nitrates from post 1 to post 6. Regression equation of the detected dependence: y = -8E - 05x + 0.0455 reliability of approximation $R^2 = 0.0002$.

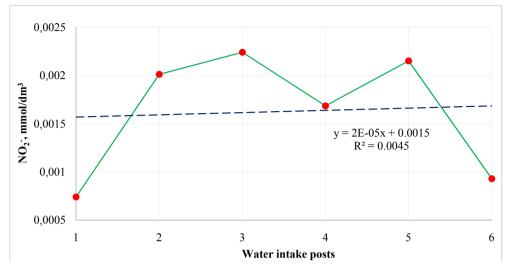


Fig. 5. Average annual concentrations of nitrite ions at the posts of water intakes of the river Psel for the period from 2010 to 2020

Analyzing Figure 5 revealed a slight increase in the total nitrite content from post 1 to post 6. There is a significant increase in post 3. Regression equation of the detected dependence: y = 2E - 05x + 0.0015 reliability of approximation $R^2 = 0.0045$.

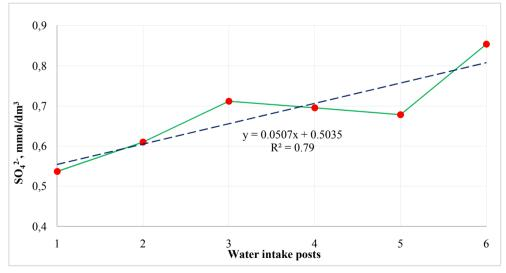


Fig. 6. Average annual concentrations of sulfate ions at the posts of water intakes of the river Psel for the period from 2010 to 2020

Figure 6 shows an increase in the content of sulfates Regression equation of the detected dependence: y = 0.0507x + 0.5035 reliability of approximation $R^2 = 0.79$.

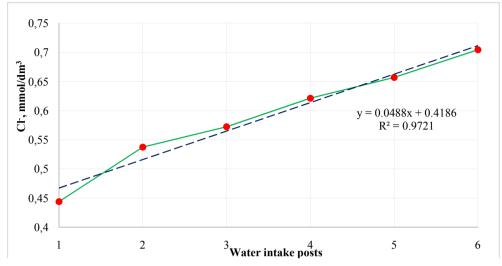


Fig. 7. Average annual concentrations of chloride ions at the posts of water intakes of the river Psel for the period from 2010 to 2020

Figure 7 shows an increase in chloride content. Regression equation of the detected dependence: y = 0.0488x + 0.4186 reliability of approximation $R^2 = 0.9721$.

Table 1 shows the average annual data on the content of pollutants (polyphosphates, ammonium ions, nitrate ions, nitrite ions, sulfate ions, chloride ions) in total at posts 1 - 6 of the river Psel.

Years	2010	2011	2012	2013	2014	2015	2016	2017	2018	2019	2020
Average annual values (PO ³⁻ ₄), mmol/dm ³	0.008	0.014	0.008	0.006	0.007	0.005	0.009	0.006	0.012	0.007	0.011
Average annual values (NH ₄ ⁺), mmol/dm ³	0.017	0.019	0.027	0.022	0.022	0.023	0.025	0.020	0.025	0.022	0.020
Average annual values (NO ₃ ⁻), mmol/dm ³	0.0013	0.0021	0.0016	0.0016	0.0034	0.0005	0.0009	0.0010	0.0021	0.0008	0.0010
Average annual values (NO ₂ ⁻), mmol/dm ³	0.031	0.064	0.047	0.042	0.051	0.069	0.026	0.040	0.042	0.018	0.022
Average annual values (SO ₄ ²⁻), mmol/dm ³	0.633	206.0	0.810	0.752	0.795	0.721	0.581	0.450	0.457	0.735	0.495
Average annual values (Cl ⁻), mmol/dm ³	0.674	0.715	0.647	0.461	0.607	0.490	0.459	0.532	0.656	0.561	0.504

Table 1. Average annual data on the content of pollutants in total for posts 1-6

Based on the data obtained, the following conclusions can be drawn. In the Psel river there is a significant increase in the content of pollutants at post 3 (Psel river, 444 km, the village of Chervone, below Sumy, administrative roads of the city). The reason for such a point increase may be the location of the fence post in the village (village of Chervone), where there are no treatment facilities. The population can discharge domestic wastewater, which contains harmful

pollutants, into surface water bodies. For example, phosphates are part of washing powders, detergents, etc. At present, there are no standards for the content of phosphates in household detergents in Ukraine. Elevated levels of nitrates indicate that the technology of water treatment is violated. Nitrates and nitrites enter the water from the effluents of industrial and agricultural enterprises. Developed agriculture also pollutes the environment, including surface water bodies, with mineral fertilizers that contain pollutants. An additional source of pollutants in the waters of the Psel river may be industrial wastewater from enterprises, in particular PJSC «Sumykhimprom».

The results of the research allow us to state a significant deterioration of the ecological condition of the river Psel, which today, due to man-made impact, leads to a deterioration of water quality and the regime of its river runoff.

CONCLUSION

Based on the data of the «Monitoring and Environmental Assessment of Water Resources of Ukraine» of the State Agency of Water Resources for 2010-2020, an analysis of changes in the ecological status of the Psel river on the average annual content of pollutants in total at posts 1 - 6. The tendencies to deterioration of the ecological condition of the surface water body have been revealed. This can be explained by the increase in man-made load on the surface water body.

This approach allows its use to analyze changes in the ecological status of such surface water bodies.

REFERENCES

1. On approval of the Procedure for state water monitoring: Post of the Cabinet of Ministers of Ukraine of September 19, 2018 № 758 Kyiv: website. URL: https://zakon.rada.gov.ua/laws/show/758-2018-%D0%BF#Text.

2. Ponomarenko R.V. Scientific and theoretical bases of reduction of technogenic loading on systems of water supply of region taking into account the basic principles of basin management of water resources: monograph / R.V. Ponomarenko, Ukraine, 2020, p. 112.

3. State Agency of Water Resources of Ukraine. State Water Agency official website: website. URL: https://www.davr.gov.ua/.

4. Kovalenko S.A., Ponomarenko R.V., Assessment of the impact of anthropogenic load on the ecological condition of the Dnieper basin / S.A. Kovalenko, R.V. Ponomarenko // Proceedings of the III All-Ukrainian scientific-practical conference «Prospective technologies for ensuring the safety of life and longevity», Ukraine, 2021, pp. 113 – 115.

5. Kovalenko S.A., Ponomarenko R.V., Interactive map of river pollution in Ukraine / S.A. Kovalenko, R.V. Ponomarenko // Collection of abstracts of the XXIV International scientific-practical online conference «Ecology, environmental protection and sustainable use of nature: education - science – production, Ukraine, 2021» pp. 41 – 42.

6. Ponomarenko R.V, Pliatsuk L.D., Kovalov P.A., Investigation of changes in the quality of the surface water body under man-caused load / R.V. Ponomarenko, L.D. Pliatsuk, P.A. Kovalov, Й. Затько // Technogenic and Ecological Safety, Ukraine, №. 8(2/2020). pp. 48 – 54. – DOI: 10.5281/zenodo.4300769, 2020

7. Ponomarenko R.V, Pliatsuk L.D., Tretiakov O.V. Kovalov P.A., Determining the ecological status of the main source of water supply in Ukraine R.V. Ponomarenko, L.D. Pliatsuk, O.V. Tretiakov. P.A. Kovalov // Technogenic and Ecological Safety, Ukraine, № 6(2/2019), pp. 69 – 77. – DOI: 10.5281/zenodo.3559035, 2019.

Scientific publication

Climate Change & Sustainable Development: New Challenges of the Century: Monograph

Editors: prof. Olena Mitryasova & prof. Piotr Koszelnik

Technical editor: Andrii Mats, Maria Curie-Skłodowska University, Lublin, Poland

Design and layout Pavel Usik

The authors of the sections are responsible for the reliability of the results.

The monograph prepared and funded under Visegrad Project. This project was made possible though Grant #22110149 from International Visegrad Fund.



ISBN 978-617-7421-80-0

Publishers: Petro Mohyla Black Sea National University, Ukraine 10, 68-Desantnykiv St., Mykolaiv, 54003, Ukraine tel.: +380512765568 e-mail: rector@chdu.edu.ua; http://www.chdu.edu.ua Rzeszow University of Technology, Poland Al. Powstańców Warszawy 12, 35-959, Rzeszow, Poland tel.: +48178651210; e-mail: kancelaria@prz.edu.pl; http://prz.edu.pl

Printed by: FOP Shvets V.M., Certificate subject publishing MK № 5078 from 01.04.2016

The authors of the sections are responsible for the reliability of the results.

The project is co-financed by the Governments of Czechia, Hungary, Poland and Slovakia though Visegrad Grant from Inretnational Visegrad Fund. The mission of the fund is to advance ideas for sustainable regional cooperation in Central Europe.

All rights reserved. No part of this publication may be reproduced, stored in a retrieval system or transmitted in any form or by any means, electronic, mechanical, photocopying, recording or otherwise without the prior permission of the publisher.

Circulation: 100 hard copies

Climate Change & Sustainable Development: New Challenges of the Century: Monograph

edited by OlenaMitryasova PiotrKoszelnik

ISBN 978-617-7421-80-0

The monograph is devoted to problems strategy of sustainable development as a road map of civilization; sustainable development of territories; sustainable use and protection of flora and fauna; environmental biochemistry, physiology and medicine; food technology in the context of sustainable development; monitoring of the atmosphere, hydrosphere and climate management; circular economy; rational use of water resources and wastewater treatment; rational use of land resources and reclamation of disturbed lands; environmental education for sustainable development.

The book is written for scientists, lecturers, postgraduate students, engineers and students who specialize in the field of environmental researches.

The monograph prepared and funded under Visegrad Project.